

## **APPLICATION FOR SUBDIVISION**

Date Filed: 11/17/2021				
*For a subdivision plat application to be consi	dered, the subdivision plat checklist must be completed.			
Property Owner's Name Wilkinson Development, Inc.				
2. Property Owner's Address PO Box 768, Nor	rth Platte, NE 69103			
3. Telephone Number <u>308-534-3090 ext 211</u>	E-Mail Address ceickhoff@wilkco.com			
for an application for rezoning as described ab	e that I/We do agree with the provisions and requirements ove. I/We the undersigned do hereby agree to allow City the City of Lexington to enter the above referenced  Signature of Applicant			
	·			
Administrative Use Only				
Date Submitted	Case Number			
Filing Fee\$100.00	Accepted By			
Cert. Of Ownership Date Advertised				
Date Sign Posted	Date of Public Hearing			

## FINAL PLAT WILKINSON ADDITION

AN ADDITION TO THE CITY OF LEXINGTON, DAWSON COUNTY, NEBRASKA

COMMERCE ROAD LOT 1 LOT 2 LOT 3 OF THE N1/2 THE SW1/4 1/2° IRON IN CONGRETE LOT 1 N 89°15'38" E (S) 205.23' 205.00 (D)/204.73' (M) N 89"15"38" E (S) 200.00' (D)/199.56' (N N 89'16'57" E (S) UNPLATTED UNPLATTED PART OF THE N1/2 OF THE SW1/4 FRONTIFR STRFFT (M) = Measured Distance (P) = Platted Distance (D) = Deeded Distance (S) = Mark Strelt Bearing on July 2021 Survey Corner Found (5/8" Rebar O = Corner Established (5/8" x 24" Capped Rebar)

LEGAL DESCRIPTION

Lot Three [3], to be vacated, Holiday Plaza Subdivision to the City of Lexington, Dawson County, Nebraska and a tract of land being part of the North Half of the Southwest Quarter (N1/2 SW1/4) of Section Seventeen (17), Township Nine (9) North, Range Twenty-one (21) West of the Sixth Principal Meridian, Dawson County, Nebraska, ALL more particularly described as follows: Referring to the Southwest corner of the North 1/2 of the Southwest 1/4 of said Section 17 and assuming the east line of said North 1/2 of the Southwest 1/4 as bearing N 01°11'12" E and all bearings contained herein are relative thereto; thence N 01°11'12" E on the aforesaid east line a distance of 500.0 feet; thence westerly a distance of 90.0 feet to a point on the west right-of-way line of U.S. Highway No. 283, said point being the southeast corner of said Lot 3; thence N 01°11'12" E on the aforesaid west right-of-way line and the east line of said Lot 3 a distance of 235.03 feet to the northeast corner of said lot; thence S 89°19'54" W on the north line of said lot a distance of 220.00 feet to the northwest corner thereof; thence S 01°08'13" W on the west line of said lot a distance 235.03 feet to the southwest corner of said lot; thence S.89°18'09" W a distance of 189.83 feet; thence S 01°02'00 W a distance of 200.00 feet; thence N 89°16'57" E a distance of 199.56 feet to the southwest corner of a tract of land deeded to the City of Lexington in a Warranty Deed recorded on Inst. 2007-1525 and filed in the Dawson County Register of Deeds; thence N 01°02'00" E on the west line of said tract a distance of 20.01 feet to the northwest corner of said tract; thence N 89°15'38" E on the north line of said tract a distance of 205.23 feet to the northeast corner thereof, said point being on the west right-of-way line of U.S. Highway No. 283; thence N 02°34'06" E on the aforesaid right-of-way line a distance of 180.03 feet to the place of beginning.

SURVEYOR'S CERTIFICATE

I, Trenton D. Snow, a Professional Land Surveyor licensed in the State of Nebraska, do hereby certify that I surveyed "WILKINSON ADDITION", an addition to the City of Lexington, Dawson County, Nebraska, as shown on the above plat. The lots are well and accurately staked and marked; the dimensions of the lots are as shown on the above plat; the lots bear their own number; and the survey was made using known and recorded monuments. All information shown hereon is true and correct to the best of my knowledge and belief.

(SEAL)

Trenton D. Snow	
Nebr. Reg. L.S. No. 626	
Date	

 $\frac{DEDICATION}{KNOW\ ALL\ MEN\ BY\ THESE\ PRESENTS,\ that\ Wilkinson\ Development,\ Inc.,\ a\ Nebraska}$ 

Corporation, by and through \_

\_\_\_\_\_(print title), being the sole owner of the land described hereon has caused the same to be surveyed, subdivided, platted and designated as "WILKINSON" ADDITION", an addition to the City of Lexington, Dawson County, Nebraska, and said owner hereby ratifies and approves the disposition of the property as shown on the above plat, and hereby dedicates to the use and benefit of the public, the streets and utility easements, if any, as shown upon said plat, and acknowledges said subdivision to be made with the free consent and in accord with the desires of said owner.

	(signature)
	(print title)
of Wilkinson D	evelopment, Inc., a Nebraska Corporation

STATE OF
COUNTY OF
The foregoing instrument was acknowledged before me this day of
, 20by(print r

Corporation.	(print title) of V	Wilkinson	Development,	Inc., a i	<b>V</b> ebraska
ou por accom					

(SEAL)

Notary Public	

ACKNOWLEDGMENTS

This is to certify that I find no regular or special taxes due on the property described within the surveyor's certificate and described within this plat, as shown on the records of this office as of this

(SEAL)

Victoria A Clements, Dawson County Treasurer

COUNTY TREASURER'S CERTIFICATE

REGISTER OF DEEDS APPROVAL

STATE OF NEBRASKA)

COUNTY OF DAWSON)

THE ABOVE AND FOREGOING "WILKINSON ADDITION" an addition to the City of Lexington, Dawson County, Nebraska, was approved and accepted for filing and recorded on the

day of	 , 20, at	_ o'clock	_ and appears in Plat
Cabinet No County, Nebraska	 in the records	of the Regist	er of Deeds of Dawson

APPROVAL OF LEXINGTON, NEBRASKA, CI	
The undersigned,	, Chairperson or Vice-Chairperson of the Cit
Planning Commission of the City of Lexington	on, Dawson County, Nebraska, does hereby
certify that the foregoing plat of "WILKINSO"	N ADDITION", an addition to the City of
	submitted to the Lexington, Nebraska, Plannin
	and that recommendation by the Lexington,
Nebraska, Planning Commission was made	

Nebraska, Planning Commission was r	nade to the City Council on thed	lay of
Signature	Title	

APPROVAL OF LEXINGTON, NEBRASKA, CITY COUNCIL

The above and foregoing plat was submitted to the City Council in and for the City of Lexington, Dawson County, Nebraska, and duly considered by this Council at its regular meeting assembled on the \_\_\_\_\_day of \_\_\_\_\_, 20\_\_\_, and upon motion duly made a \_\_\_, 20\_\_\_, and upon motion duly made and recorded, the same was approved, solely within the terms and meanings of Sections 16-901 through 16-904, inclusive, R.R.S. 1943 (as amended) in all respects by a majority vote of the members of such council.

TTEST:	
	JOHN FAGOT
	PRESIDENT OF THE COUNCIL
	AND EX-OFFICIO MAYOR

PAMELA BARUTH	
CITY CLERK	

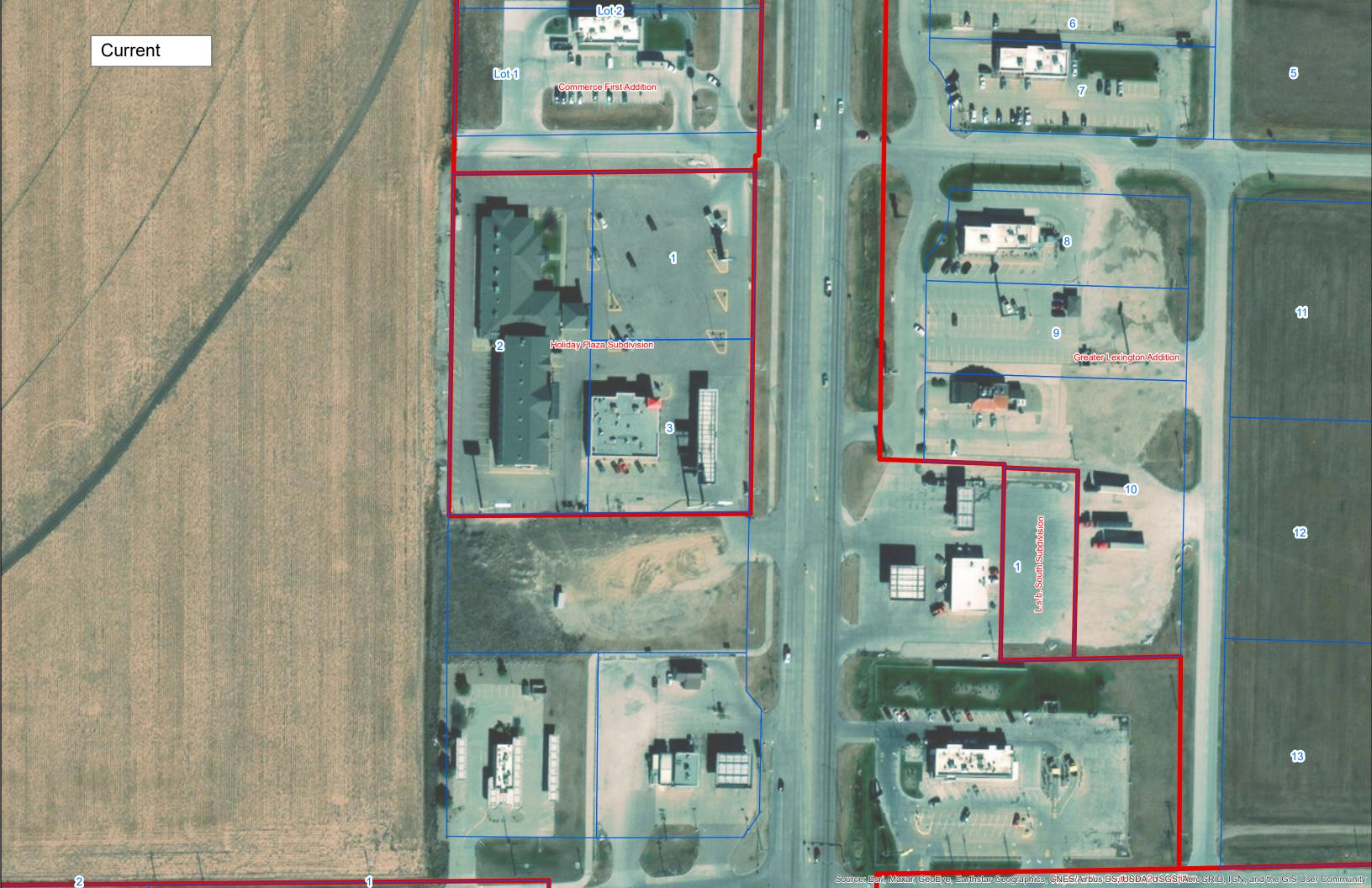
Dated this \_\_\_\_\_ day of \_\_\_\_\_, 20\_\_\_

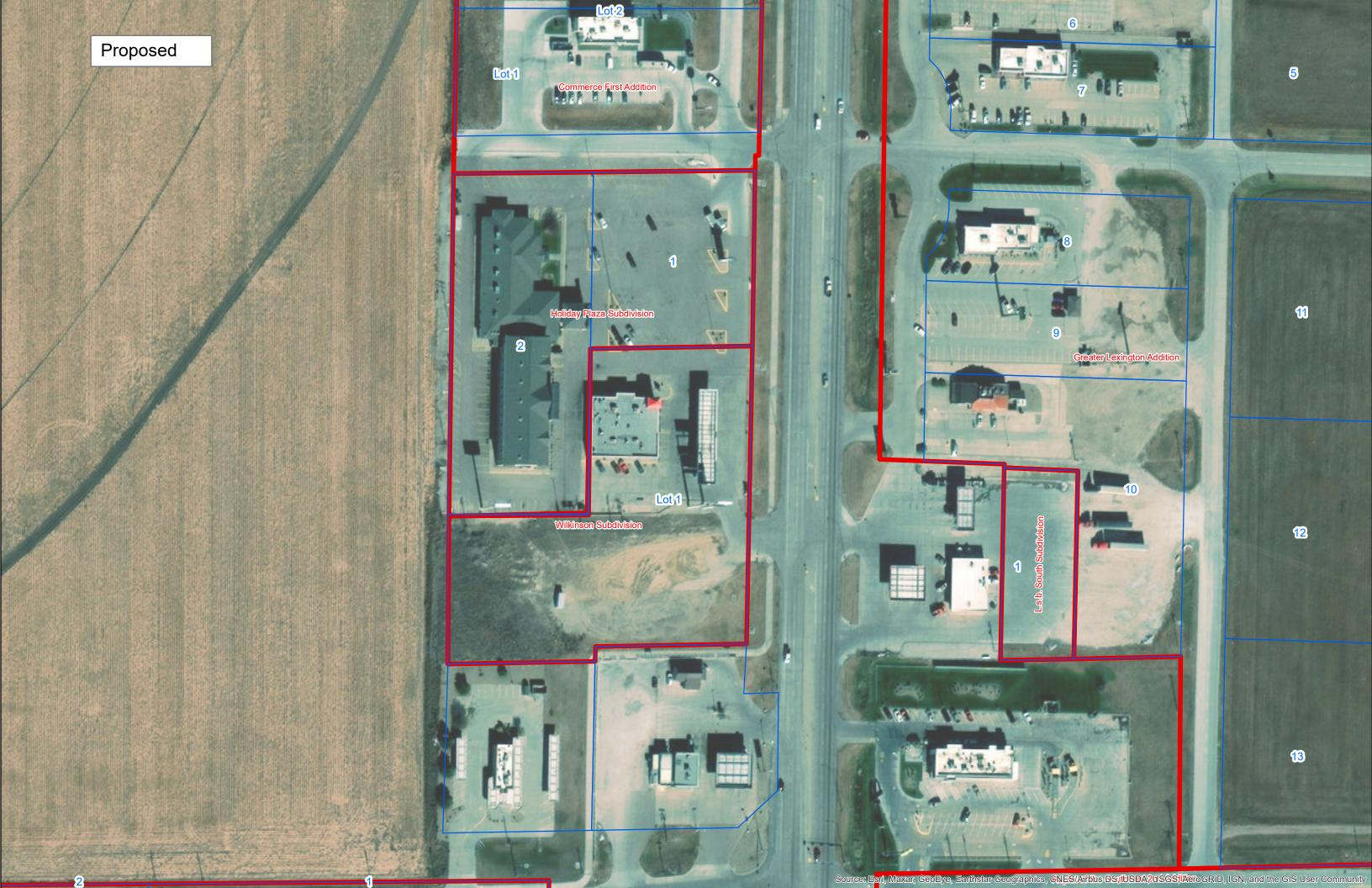
(SEAL)

TRENTON D. SNOW, LLC



NOTE: 2.96 Ac± TOTAL

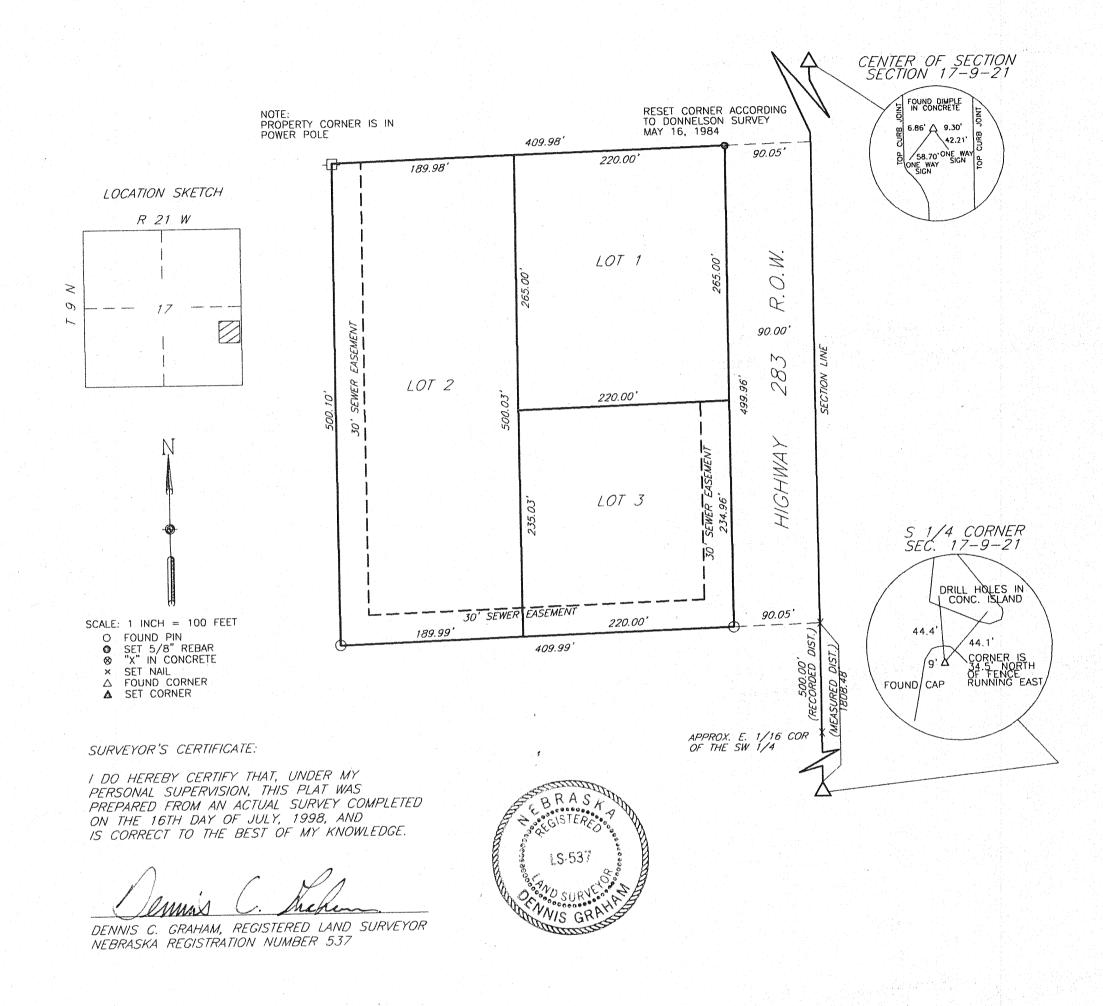




## HOLIDAY PLAZA SUBDIVISION

FORMERLY A TRACT IN THE N 1/2 OF THE SW 1/4, SECTION 17, T. 9 N., R. 21 W., DAWSON COUNTY, NEBRASKA

FINAL PLAT



LEGAL DESCRIPTION:

A tract of land in the North—Half of the Southwest Quarter of Section 17, Township 9 North, Range 21 West of the 5th P.M., Dawson County, Nebraska, and more particularly described as follows: Beginning at a point 500.00 feet North of the Southeast Corner of said North—Half of the Southwest Quarter of Section 17, Township 9 North, Range 21 West of the 6th P.M., Dawson County Nebraska: Thence North and along the East line of the Southwest Quarter of said Section 17, a distance of 500.00 feet, Thence West 500.00 feet and parallel to the South line of said North—Half of the Southwest Quarter of said Section 17; Thence South 500.00 feet parallel to the East line of said North—Half of the Southwest Quarter of said Section 17; Thence East 500.00 feet and parallel to the South line of said North—Half of the Southwest Quarter of said Section 17 to the Place of Beginning, excepting the East 90 feet thereof which was here to before conveyed to the State of Nebraska.

PLANNING COMMISSION APPROVAL	
This is to certify that the above plat was presented to the Planning Commission of the City of Lexington, Nebraska, at a regular meeting of the day of day of, approved and accepted by the Planning Commission on said date.	199 <u>99</u> , and was
President of the Planning Commission	
그, 그 그 그리 그 결국도 그리다 [17] [1] 그렇게 그렇는데 그 그는 그리는 것으로 하지 않는데 되었다.	
DEDICATION	
We, Gilbert E. Wilkinson and Lynn D. Wilkinson, being the owners and proprietors of the land shown in the accompanying plat, and having caused an accurate plat of the described area to be made, describing the lots, of such Subdivision and designating the lots by number, making known that said Subdivision is made in accordance with my desires.	
OWNERS:  Gilbert E. Wilkinson  Lynn D. Wilkinson  Lynn D. Wilkinson	
Gilbert E. Wilkinson Lynn D. Wilkinson	
State of Nebraska)	
County of LINCOLN )	u A A A Z
The foregoing instrument was acknowledged before me on the day of	<i>M</i> #Y
Martha Race A GENERAL NOVARY State of Nedraske Martha RACE MARTHA RACE MARTHA RACE MARTHA RACE	
Notary Public My Come Exp 6/2/12002	
LOT 2	
OWNERS: Lexington Lodging, L.T.D.	
QQM/o-	
Gilbert E. Wilkinson, member of	
Wilkinson Family L.L.C., General Partner	
State of Nebraska) SS)	
The foregoing instrument was acknowledged before me on the	MAY.
Martha Pace A GENERAL HOTARY-State of Nebraska Notary Public	
Notary Public Acce A CINERAL NOTARY-State of Nebraska MARTHA BACE	
State of Nebraska) SS)	
County of Dawson)  This plat was approved and accepted for filing and recording on	
<u>Luth Meyer by Collen arms, Depui</u> Register of Deeds	ty

CITY COUNCIL APPROVAL

The Plat of HOLIDAY PLAZA SUBDIVISON, a part of the North Holl of the South South County, Quarter of Section 17, Township 9 North, Range 21 West of the 6th P.M., Dawson County, Nebraska, duly made out, acknowledged and certified to be and the same hereby is approved and ordered, filed and recorded in the Office of the Register of Deeds of Dawson County, Nebraska.

President of the Council



308-995-8706

7-89

