CITY OF LEXINGTON, NEBRASKA PLANNING COMMISSION June 5, 2013

A Regular Meeting of the Lexington Planning Commission was held Wednesday, June 5, 2013, in the Council Chambers at the Lexington City Hall, 406 East 7th Street, Lexington, Nebraska, at 5:30 p.m. Commissioners present were Seth McFarland, Doug Heineman, Cathy Fagot, Ellie Vazquez, Sir Keevin Hardiman, Steve Smith, and Curt Bennett. Members Nancy Evans and Rusty Sutton were absent. City Officials present were City Manager Joe Pepplitsch, Assistant City Manager Dennis Burnside, City Attorney Will Weinhold, Building Inspector Bill Brecks, and Secretary Pamela Berke. The press was presented by the Kearney Hub.

- NOTICE: Notice of the meeting was given in advance, thereof by publication in the Lexington Clipper-Herald, the designated method for giving notice, as shown by the Affidavit of Publication attached to these Minutes. Notice of the meeting was simultaneously given to the Chairman and all Members of the Planning Commission. The proceedings hereafter shown were taken while the convened meeting was open to the attendance of the public. All items presented and discussed on the Agenda were available for public inspection. **CALL TO ORDER:** The meeting was called to order by Chair Seth McFarland. McFarland informed the public that the Open Meetings Act is posted in the Meeting Room at the Lexington City Hall, located at 406 East 7th Street, Lexington, Nebraska. **MINUTES – MEETING** Minutes of the Regular Meeting held Wednesday, May 15, 2013, were presented to the Commission for 5-15-13 consideration and approval. Fagot requested correction of names for the conservation easement to read "John" instead of "Larry". Moved by Smith, seconded by Fagot, to approve Voting "ave" were Minutes as corrected. Roll call. Heineman, Vazquez, Hardiman, Fagot, Smith, McFarland. Bennett was absent from the vote. Motion carried. **PUBLIC HEARING:**
- PUBLIC HEARING: McFarland opened a public hearing to consider a rezoning application by Dave Fagot for property located at 209 and 211 South Adams. The owner would like the properties to be rezoned from R1 to M1 as his intent is to construct storage buildings on the lots. The lots are no longer consistent with the characteristics of the R1 designation, due to the proximity to the Adams Street viaduct. Following questioning and discussion, the public hearing was closed. Moved by Smith, seconded by Fagot, to recommend to the City Council, approval of the rezoning application as presented. Roll call.

Voting "aye" were Bennett, Hardiman, Vazquez, Heineman, Fagot, Smith, McFarland. Motion carried.

- SUBDIVISION: Irving P. Hiatt requested Commission consideration of a preliminary plat for Westminster Woods Second Addition. He explained that with changes in the zoning designation from A1 to R1, he intends to create 8 residential lots for sale. Discussion regarding the preliminary plat included public and private roads, access and maintenance of roads, topographic drainage, and drainage and access easements. Following discussion, moved by Fagot, seconded by Bennett, to table the subdivision issue until the developer has addressed concerns on the preliminary plat. Roll call. Voting "aye" were Hardiman, Smith, Bennett, Fagot, McFarland. Heineman and Vazquez abstained from the vote. Motion carries.
- **REZONING:** McFarland opened a public hearing to consider a rezoning application by Westminster Woods LLC for property currently zoned as A1 to R1 in Westminster Woods Second Addition. Irving P. Hiatt outlined plans for the property to be used as residential lots. The public hearing was closed. Following discussion, moved by Fagot, seconded by Bennett, to approve the zoning application contingent upon the approval of the final plat for the Westminster Woods Second Addition. Roll call. Voting "aye" were Vazquez, Hardiman, Smith, Bennett, Fagot, McFarland. Heineman abstained. Motion carries.
- **ROUNDTABLE:** Burnside reminded Commission and Staff of the public hearing to be held on Wednesday, June 26, which will be the next regular meeting due to holiday scheduling. This hearing will be for the final draft of the Comprehensive Plan.
- ADJOURNMENT: There being no further business to come before the Lexington Planning Commission, Chair McFarland declared the meeting adjourned.

Respectfully submitted, Pamela Berke Planning Commission Secretary

Admi	nistrativ	alles	Omb.
Aami	nistrativ	e use	Univ

Date Submitted______ Filing Fee____\$100.00 Date Advertised_____ Case Number___ Accepted By____

Date Property Posted____

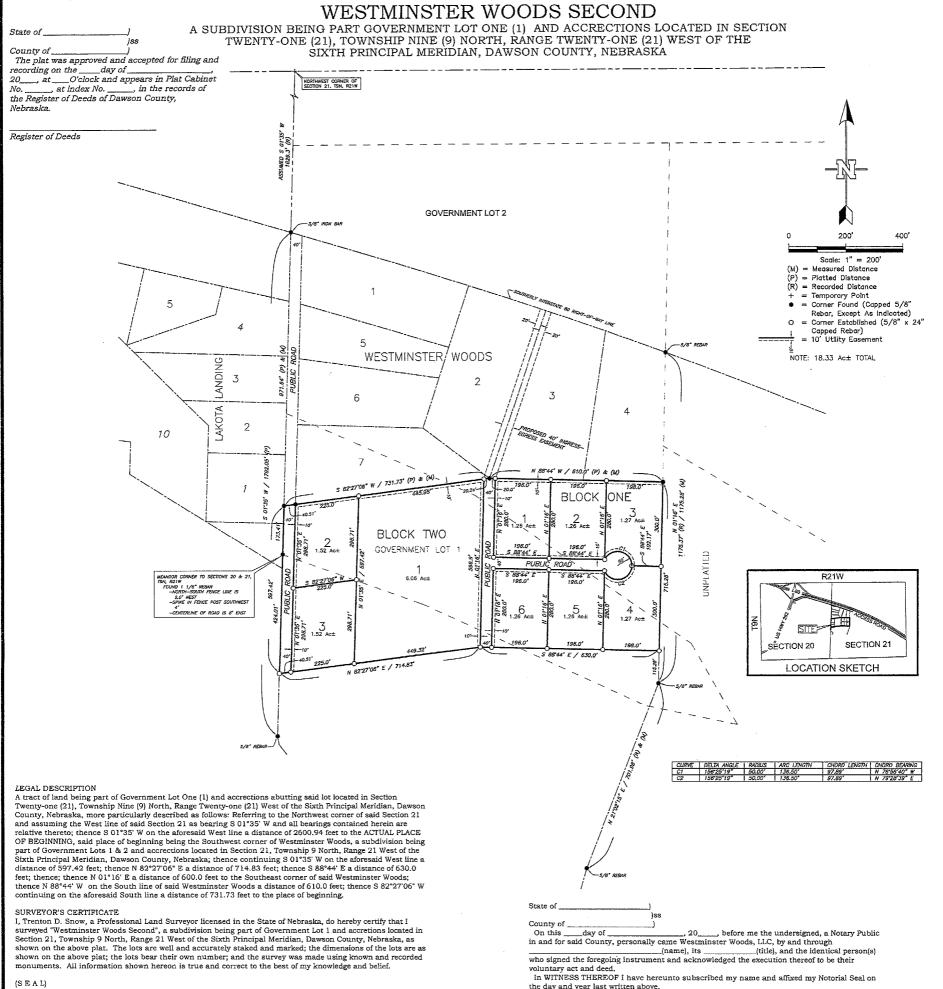
SUBDIVISION PLAT APPLICATION

CITY OFLEXINGTON

- 1. Applicant's Name Irving P Hiatt
- 2. Applicant's Address 1405 WILLOW ROAD, BERTHOUD CO 80513
- 3. Applicant's Telephone Number 308) 530-4645
- 4. Within City Limits No Within Zoning Jurisdiction Yes

Hint by Fall Bry Signature Of Applicant

Date Paid



the day and year last written above

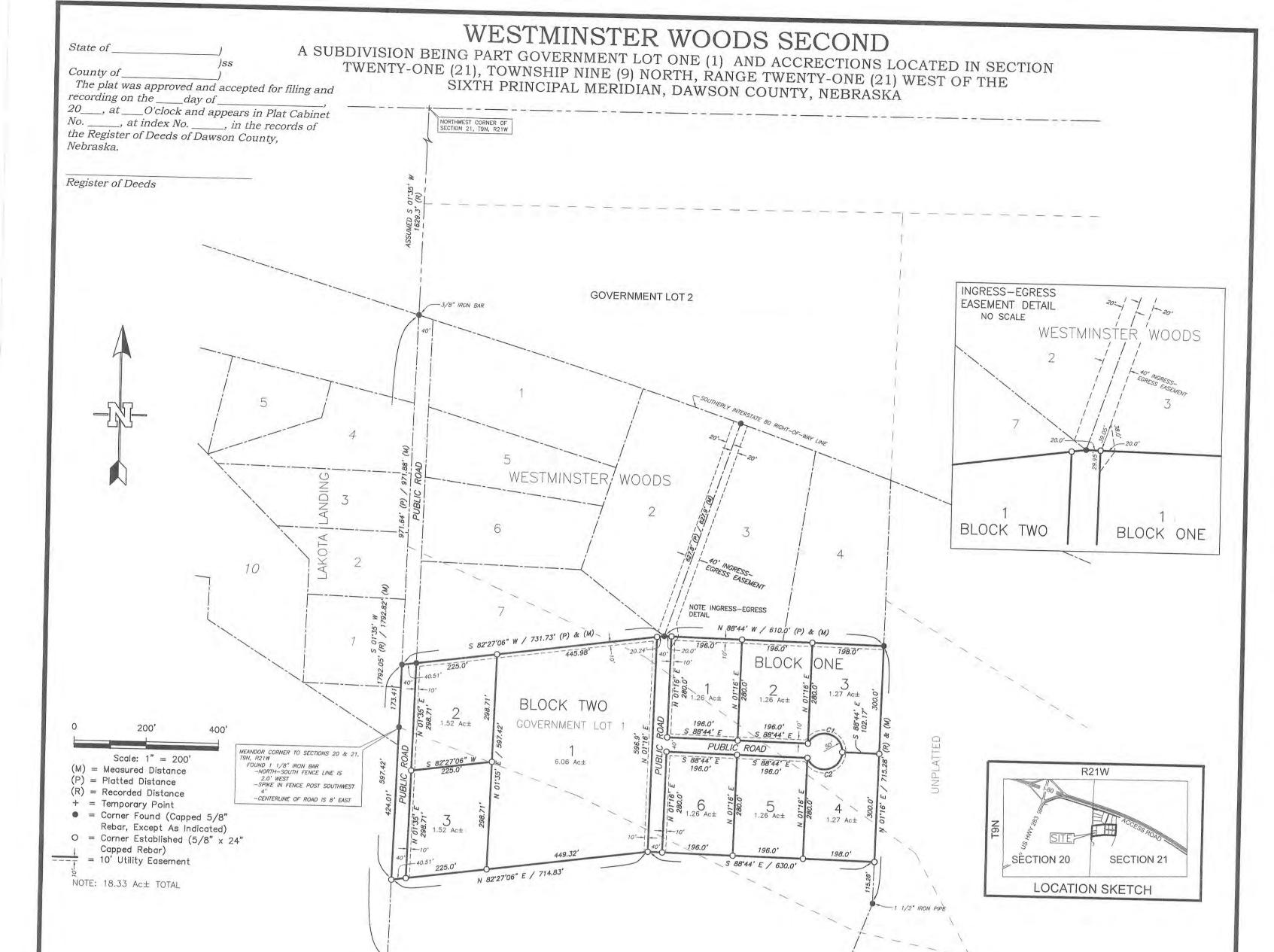
Trenton D. Snow Nebr. Reg. L.S. No. 626 Notory Public

(SEAL)

	Date:	PLANNING COMMISSION APPROVAL This is to certify that the above plat was presented to the Planning Commission Lexington, Nebraska, at a regular meeting on theday of, 20, a approved and accepted by the Planning Commission on said date.	
	DEDICATION I/We Westminster Woods, LLC, by and through(print name), its (print title), being the owners and proprietors of the land shown on the accompanying plat, and having caused an accurate plat of the described area to be made, describing the Lots, Roads and Utility Easements of such Subdivision and designating the Lots by number, do hereby dedicate the Raod and Utility Easements therein to the use and benefit of the public and do state and make known that said Subdivision is made in accordance with our desires.	Dated President of the Planning Commission CITY COUNCIL APPROVAL This is to certify that the above plat was accepted and approved by the Council of the City of Lexington, Nebraska, at a regular meeting on the day of, 20, by a resolution duly passed at said meeting. The Plat of "WESTMINSTER WOODS SECOND", a subdivision being part of Government Lot 1 and accretions located in Section 21, Township 9 North, Range 21 West of the Sixth Principal Meridian, Dawson County, Nebraska, duly made out, acknowledged and certified to be and the same hereby is approved, ordered, filed and recorded in the Office of the Register	
	Westminster Woods, LLC	of Deeds of Dawson County, Nebraska. RESOLUTION No	
	(Title)		ON D. SNOW
	(Date)	ATTEST: A Land Su City Clerk	urveying Company
2-0116-1885		President of the Council	

TRENTON D. SNOW, LLC A Land Surveying Company

1309 Contral Avenue P.O. Box 177 Koarnoy, NE 6884 Offico: (308) 234-1784 Fux: (308) 237-7675 Collular: (308) 293-108



LEGAL DESCRIPTION

A tract of land being part of Government Lot One (1) and accrections abutting said lot located in Section Twenty-one (21), Township Nine (9) North, Range Twenty-one (21) West of the Sixth Principal Meridian, Dawson County, Nebraska, more particularly described as follows: Referring to the Northwest corner of said Section 21 and assuming the West line of said Section 21 as bearing S 01°35' W and all bearings contained herein are relative thereto; thence S 01°35' W on the aforesaid West line a distance of 2600.94 feet to the ACTUAL PLACE OF BEGINNING, said place of beginning being the Southwest corner of Westminster Woods, a subdivision being part of Government Lots 1 & 2 and accrections located in Section 21, Township 9 North, Range 21 West of the Sixth Principal Meridian, Dawson County, Nebraska; thence continuing S 01°35' W on the aforesaid West line a distance of 597.42 feet; thence N 82°27'06" E a distance of 714.83 feet; thence S 88°44' E a distance of 630.0 feet; thence; thence N 01°16' E a distance of 600.0 feet to the Southeast corner of said Westminster Woods; thence N 88°44' W on the South line of said Westminster Woods a distance of 610.0 feet; thence S 82°27'06" W continuing on the aforesaid South line a distance of 731.73 feet to the place of beginning.

5/8" REBAR-

SURVEYOR'S CERTIFICATE

I, Trenton D. Snow, a Professional Land Surveyor licensed in the State of Nebraska, do hereby certify that I surveyed "Westminster Woods Second", a subdivision being part of Government Lot 1 and accretions located in Section 21, Township 9 North, Range 21 West of the Sixth Principal Meridian, Dawson County, Nebraska, as shown on the above plat. The lots are well and accurately staked and marked; the dimensions of the lots are as shown on the above plat; the lots bear their own number; and the survey was made using known and recorded monuments. All information shown hereon is true and correct to the best of my knowledge and belief.

(SEAL)

Trenton D. Snow Nebr. Reg. L.S. No. 626

Date:

DEDICATION

I/We Westminster Woods, LLC, by and through Ronald L. Hiatt, its Managing Member and Irving P. Hiatt, its Managing Member, being the owners and proprietors of the land shown on the accompanying plat, and having caused an accurate plat of the described area to be made, describing the Lots, Roads and Utility Easements of such Subdivision and designating the Lots by number, do hereby dedicate the Raod and Utility Easements therein to the use and benefit of the public and do state and make known that said Subdivision is made in accordance with our desires.

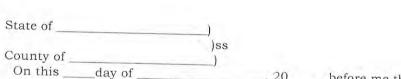
(Signature)

manging Partner _(Title) 11-22-13

(Date) Ronald L. Hiatt, its Managing Member Westminster Woods, LLC

(Signature) manaply _(Title)

11-22 2013 (Date) Irving P. Hiatt, its Managing Member Westminster Woods, LLC



)ss

, 20____, before me the undersigned, a Notary Public in and for said County, personally came Westminster Woods, LLC, by and through Ronald L. Hiatt, its Managing Member and the identical person(s) who signed the foregoing instrument and acknowledged the execution thereof to be their voluntary act and deed. In WITNESS THEREOF I have hereunto subscribed my name and affixed my Notorial Seal on

CURVE DELTA ANGLE

RADIUS ARC LENGTH

97.89

N 76'56'40" W

the day and year last written above.

Notory Public

State of ____

County of ____

On this _____day of ____ _, 20____, before me the undersigned, a Notary Public in and for said County, personally came Westminster Woods, LLC, by and through Irving P. Hiatt, its Managing Member and the identical person(s) who signed the foregoing instrument and acknowledged the execution thereof to be their voluntary act and deed. In WITNESS THEREOF I have hereunto subscribed my name and affixed my Notorial Seal on the day and year last written above.

Notory Public

(SEAL)

Dated

(SEAL)

PLANNING COMMISSION APPROVAL

This is to certify that the above plat was presented to the Planning Commission of the City of Lexington, Nebraska, at a regular meeting on the _____day of ___ , 20_, and was approved and accepted by the Planning Commission on said date.

President of the Planning Commission

CITY COUNCIL APPROVAL

This is to certify that the above plat was accepted and approved by the Council of the City of Lexington, Nebraska, at a regular meeting on the

_, 20____, by a resolution duly passed at said meeting. __day of ___ The Plat of "WESTMINSTER WOODS SECOND", a subdivision being part of Government Lot 1 and accretions located in Section 21, Township 9 North, Range 21 West of the Sixth Principal Meridian, Dawson County, Nebraska, duly made out, acknowledged and certified to be and the same hereby is approved, ordered, filed and recorded and recorded in the Office of the Register of Deeds of Dawson County, Nebraska.

RESOLUTION No.

ATTEST:

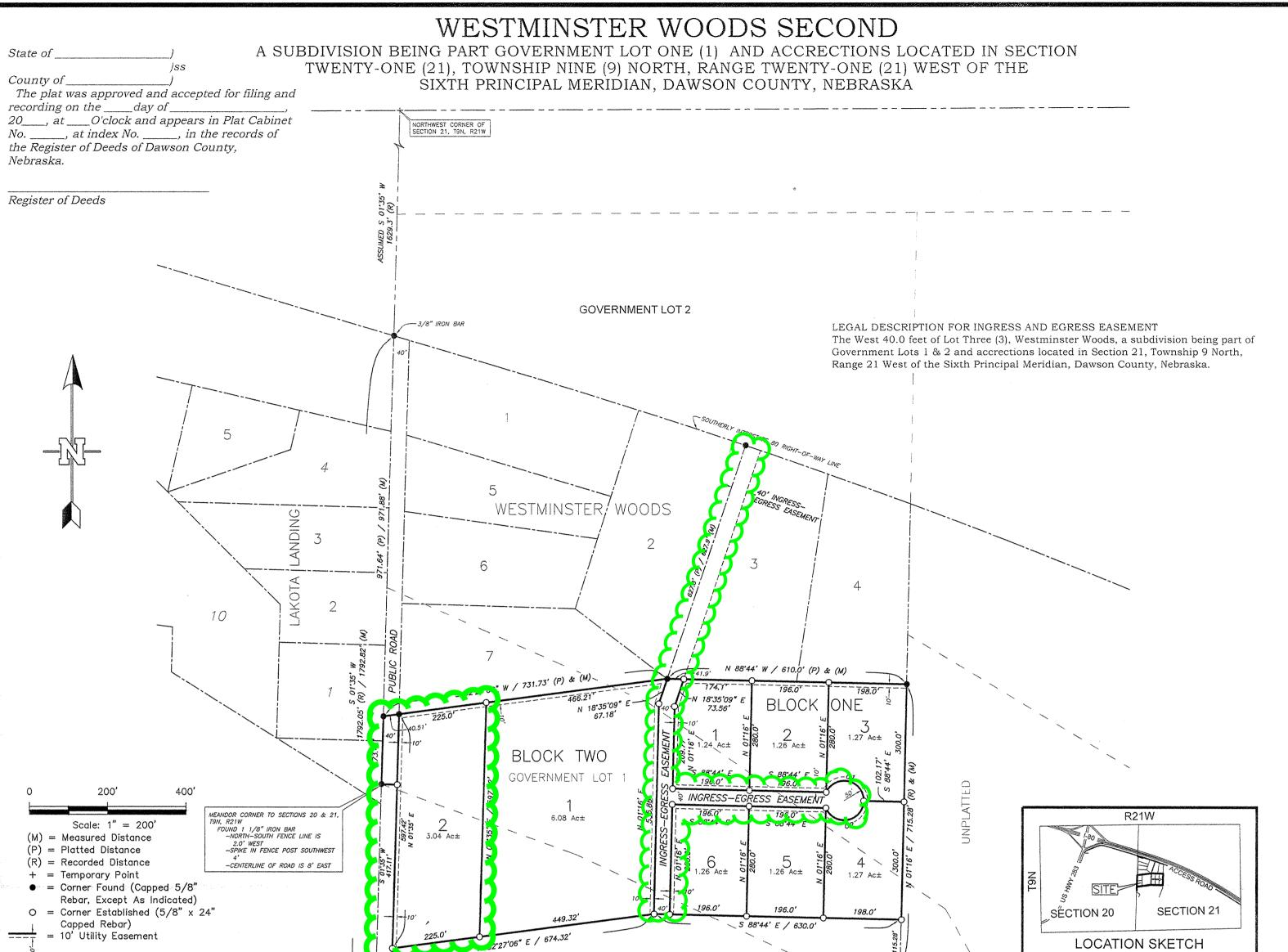
City Clerk

President of the Council



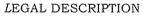
TRENTON D. SNOW, LLC

1309 Central Avenue P.O. Box 1772 Kearney. NE 68848 Office: (308) 234-1764 Fax: (308) 237-7679 Cellular: (308) 293-1085



NOTE: 17.95 Ac± TOTAL NOTE: PLAT REVISED AUGUST 27, 2014

C²-2700 - 7



A tract of land being part of Government Lot One (1) and accrections abutting said lot located in Section Twenty-one (21), Township Nine (9) North, Range Twenty-one (21) West of the Sixth Principal Meridian, Dawson County, Nebraska, more particularly described as follows: Referring to the Northwest corner of said Section 21 and assuming the West line of said Section 21 as bearing S 01°35' W and all bearings contained herein are relative thereto; thence S 01°35' W on the aforesaid West line a distance of 2600.94 feet to the ACTUAL PLACE OF BEGINNING, said place of beginning being the Southwest corner of Westminster Woods, a subdivision being part of Government Lots 1 & 2 and accrections located in Section 21, Township 9 North, Range 21 West of the Sixth Principal Meridian, Dawson County, Nebraska; thence continuing S 01°35' W on the aforesaid West line a distance of 173.41 feet to the Southwest corner of said Government Lot 1; thence S 88°25' E a distance of 40.0 feet; thence S 01°35' W a distance of 417.11 feet; thence N 82°27'06" E a distance of 674.32 feet; thence S 88°44' E a distance of 630.0 feet; thence; thence N 01°16' E a distance of 600.0 feet to the Southeast corner of said Westminster Woods; thence N 88°44' W on the South line of said Westminster Woods a distance of 610.0 feet; thence S 82°27'06" W continuing on the aforesaid South line a distance of 731.73 feet to the place of beginning.

5/8" REBAR-

SURVEYOR'S CERTIFICATE

I, Trenton D. Snow, a Professional Land Surveyor licensed in the State of Nebraska, do hereby certify that I surveyed "Westminster Woods Second", a subdivision being part of Government Lot 1 and accretions located in Section 21, Township 9 North, Range 21 West of the Sixth Principal Meridian, Dawson County, Nebraska, as shown on the above plat. The lots are well and accurately staked and marked; the dimensions of the lots are as shown on the above plat; the lots bear their own number; and the survey was made using known and recorded monuments. All information shown hereon is true and correct to the best of my knowledge and belief.

(SEAL)

Trenton D. Snow Nebr. Reg. L.S. No. 626

Date:_____

DEDICATION

I/We Westminster Woods, LLC, by and through Ronald L. Hiatt, its Managing Member and Irving P. Hiatt, its Managing Member, being the owners and proprietors of the land shown on the accompanying plat, and having caused an accurate plat of the described area to be made, describing the Lots, Roads and Utility Easements of such Subdivision and designating the Lots by number, do hereby dedicate the Raod and Utility Easements therein to the use and benefit of the public and do state and make known that said Subdivision is made in accordance with our desires.

______(Signature) ______(Title) ______(Date) Ronald L. Hiatt, its Managing Member Westminster Woods, LLC ______(Signature) ______(Title) ______(Date) Irving P. Hiatt, its Managing Member

State of ____ lss County of ____ _, 20____, before me the undersigned, a Notary Public On this _____day of _____ in and for said County, personally came Westminster Woods, LLC, by and through Ronald L. Hiatt, its Managing Member and the identical person(s) who signed the foregoing instrument and acknowledged the execution thereof to be their voluntary act and deed. In WITNESS THEREOF I have hereunto subscribed my name and affixed my Notorial Seal on the day and year last written above. (SEAL) Notory Public State of ____)ss County of ____ On this _____day of _____ __, 20____, before me the undersigned, a Notary Public in and for said County, personally came Westminster Woods, LLC, by and through Irving P. Hiatt, its Managing Member and the identical person(s) who signed the foregoing instrument and acknowledged the execution thereof to be their voluntary act and deed. In WITNESS THEREOF I have hereunto subscribed my name and affixed my Notorial Seal on the day and year last written above associated and a second state of the second s (SEAL) Notory Public PLANNING COMMISSION APPROVAL This is to certify that the above plat was presented to the Planning Commission of the City of Lexington, Nebraska, at a regular meeting on the _____day of _____, 20__, and was approved and accepted by the Planning Commission on said date. Dated President of the Planning Commission

CITY COUNCIL APPROVAL

This is to certify that the above plat was accepted and approved by the Council of the City of Lexington, Nebraska, at a regular meeting on the

_____day of ______, 20____, by a resolution duly passed at said meeting. The Plat of "WESTMINSTER WOODS SECOND", a subdivision being part of Government Lot 1 and accretions located in Section 21, Township 9 North, Range 21 West of the Sixth Principal Meridian, Dawson County, Nebraska, duly made out, acknowledged and certified to be and the same hereby is approved, ordered, filed and recorded and recorded in the Office of the Register of Deeds of Dawson County, Nebraska.

RESOLUTION No.

ATTEST: ______City Clerk

President of the Council



TRENTON D. SNOW, LLC

2-0116-